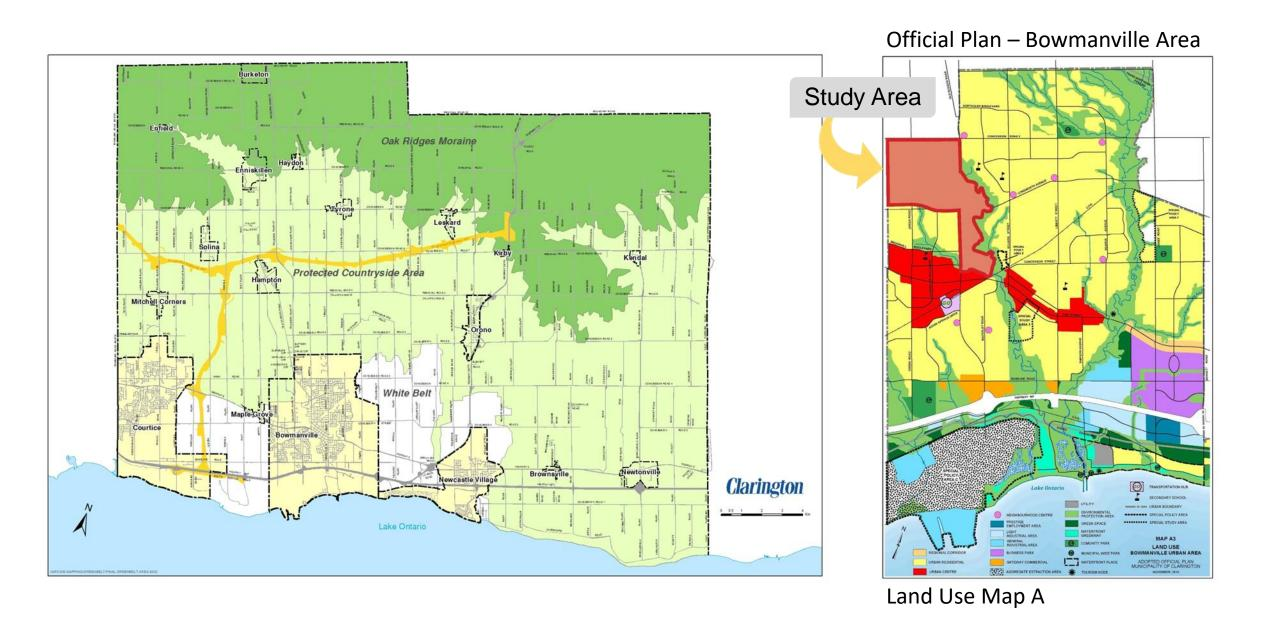


SECONDARY PLAN STUDY AREA CONTEXT



SECONDARY PLAN STUDY AREA CONTEXT



PURPOSE

The Brookhill Secondary Plan Update will advance the forward-thinking policy framework approved over 10 years ago for a dynamic mixed use community by:

- updating the land use planning framework and urban design guidelines;
- refining and updating the development plan; and,
- preparing new technical studies.







TEAM

Municipality of Clarington Municipal Staff

Project Management and Municipal Planning The Planning Partnership (TPP)

Municipal ServicesSCS Consulting Group (SCS)

Transportation

R.J. Burnside

Natural Environment PLANB Natural Heritage









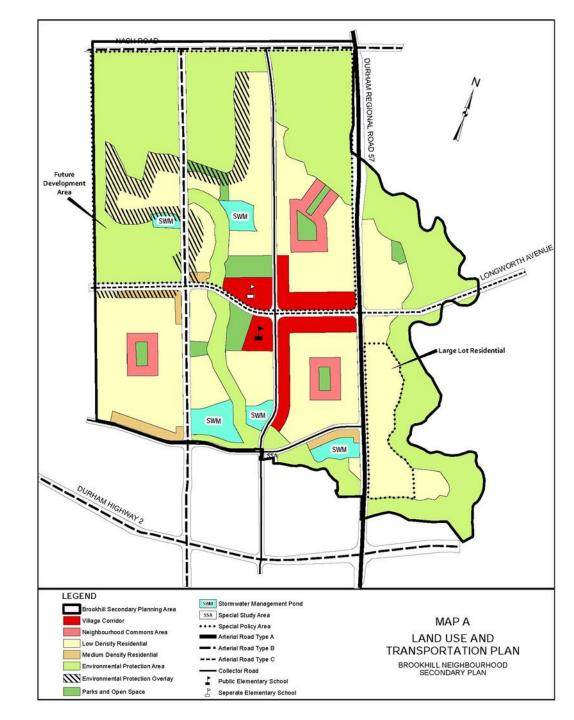


WHAT IS A SECONDARY PLAN?

A policy document prepared under the Planning Act to provide detailed local development policies to guide growth in a defined area.

It establishes:

- an appropriate mix of land uses;
- the height and density of buildings;
- the road network, trails and transit routes;
- the parkland system; and,
- protection for the natural heritage system.



INTEGRATED PROCESS

- The "Integrated Approach" recognizes the desirability of integrating and coordinating the planning and approval processes to satisfy the requirements of the Planning Act and Environmental Assessment Act.
- The Secondary Plan Update is a Master Planning Process that will follow Phases 1 and 2 of Schedule 'C' of the Municipal Class Environmental Assessment (MCEA) process.



SECONDARY PLAN AREA



2007 SECONDARY PLAN (white)

Size: 300 hectares (740 acres)

Approved for:

- 2,800 Residential units: singles, semi's, townhouses, low-rise apartments
- Retail and Service Commercial
- Schools and Places of Worship
- Parks and Open Spaces

2018 UPDATE (red)

Size: +200 hectares (495 acres)

Brookhill Update Study Area Secondary Plan Boundary

SECONDARY PLAN AREA









2007 SECONDARY PLAN

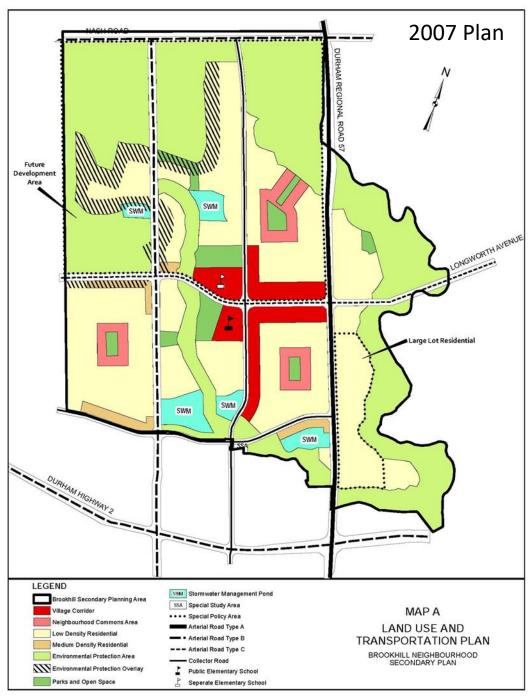
Secondary Plan is based on the principles of **New Urbanism**:

- Focus multi-centered, village corridor, neighbourhoods with central focus within a 5 minute walk
- Connections/Linkages connected network of roads, system of trails, linked to existing neighbourhoods
- Uses diversity of housing types and mix of uses to support transit and commercial activity









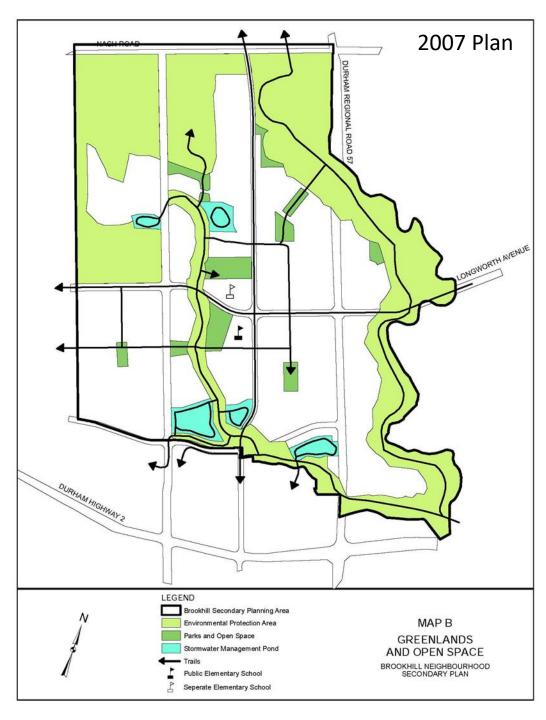
2007 SECONDARY PLAN

- Greenlands connected system of parks, natural heritage system, and stormwater ponds
 Infrastructure – municipal services provided in a cost effective manner
- Environmental Sustainability and Energy
 Conservation environmental, energy, and water conservation
- Design Excellence buildings, streetscapes, parks, and infrastructure distinctive and aesthetically pleasing









WHY A NEW SECONDARY PLAN?

This update shall **implement** the policies of the Clarington Official Plan, the Durham Region Official Plan, and the Provincial Policy Statement and the Growth Plan.



The work will address:

- New targets for growth in terms of intensification and the density of development;
- Clarington's Priority Green Development Framework;
- Updating the natural heritage system;
- Updating the engineering elements of the plan:
 - Stormwater drainage
 - Transportation
 - Servicing

UPDATED SECONDARY PLAN

The updated Secondary Plan will address four priorities:



1. SUSTAINABILITY AND CLIMATE CHANGE

Sustainable "green lens" approach to development

2. URBAN DESIGN

High quality aesthetic and design, building on the urban design excellence in the Brookhill Secondary Plan

3. AFFORDABLE HOUSING

30% of all new housing to be affordable

4. COMMUNITY ENGAGEMENT

Range of online and face to face engagement

CONSULTATION

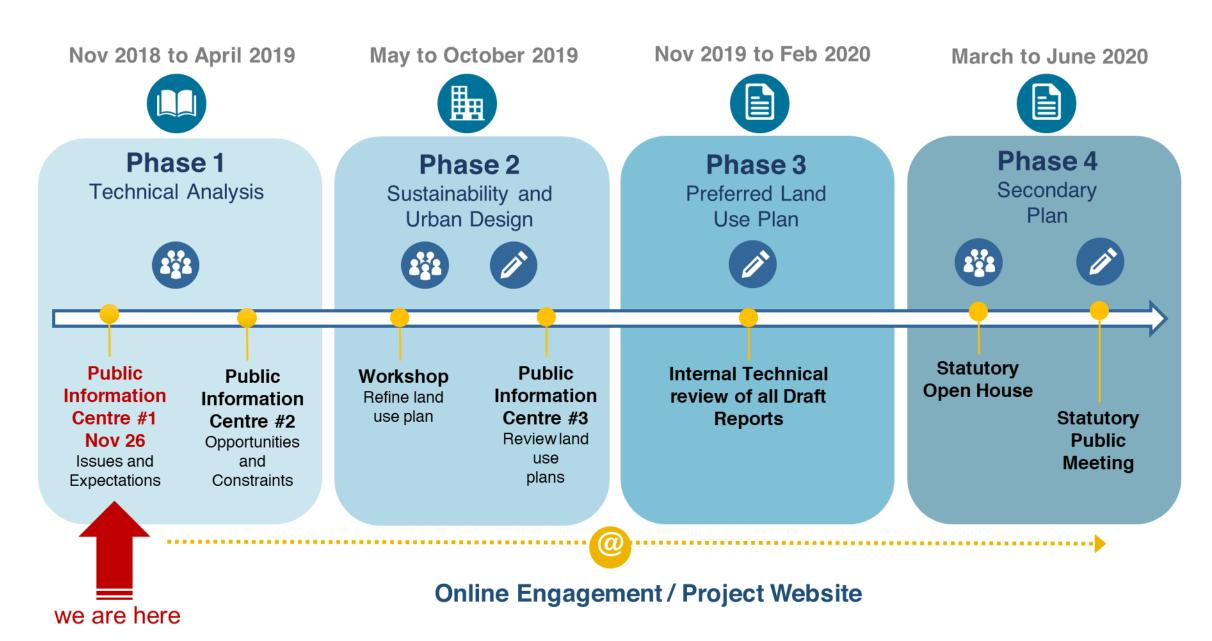


TABLE GROUP ACTIVITY #1



 Review the principles included in the 2007 Secondary Plan.

Add words or phrases that should be considered in the update.

TABLE GROUP ACTIVITY #2

SECONDARY PLAN UPDATE CLARINGTO

What is important to you in considering the four priorities for this Update?

- 1. Sustainability and Climate Change
- 2. Urban Design
- 3. Affordable Housing
- 4. Community Engagement



Visit our website for updates

www.clarington.net/Brookhill

Municipality of Clarington



Carlos Salazar, MCP, MCIP, RPP Manager, Community Planning and Design csalazar@clarington.net



Paul Wirch, RPP
Senior Planner
pwirch@clarington.net



David Addington, RPP
Planner II
daddington@clarington.net



Karen Richardson, P. Eng.

Manager, Development Engineering

krichardson@clarington.net

The Planning Partnership

Dan Leeming <u>dleeming@planpart.ca</u>

Ron Palmer rplamer@planpart.ca

Donna Hinde dhinde@planpart.ca

Stacey McCulloch smcculloch@planpart.ca