

## Attachment 1

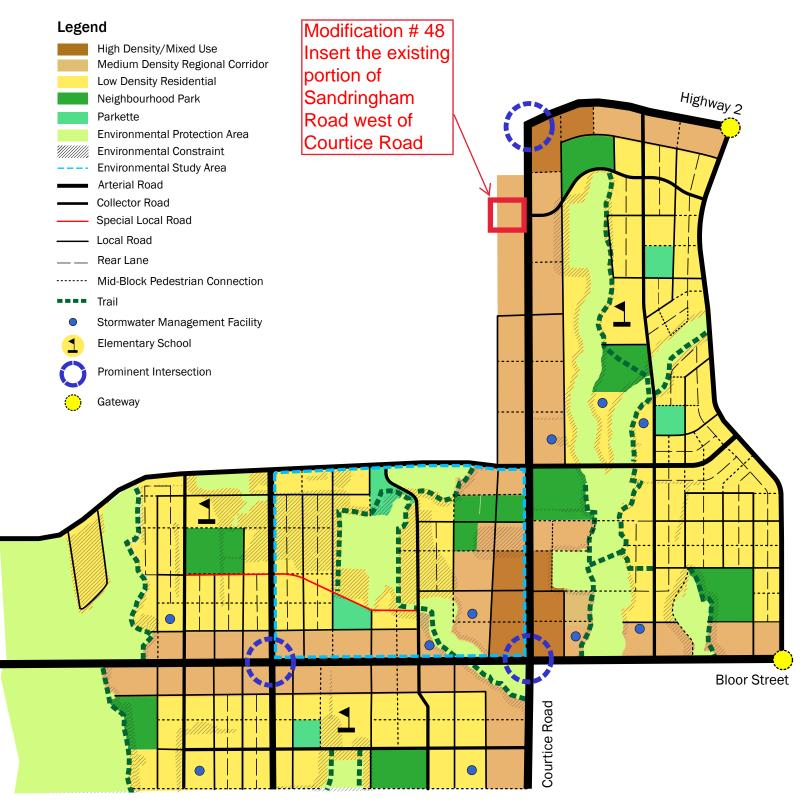
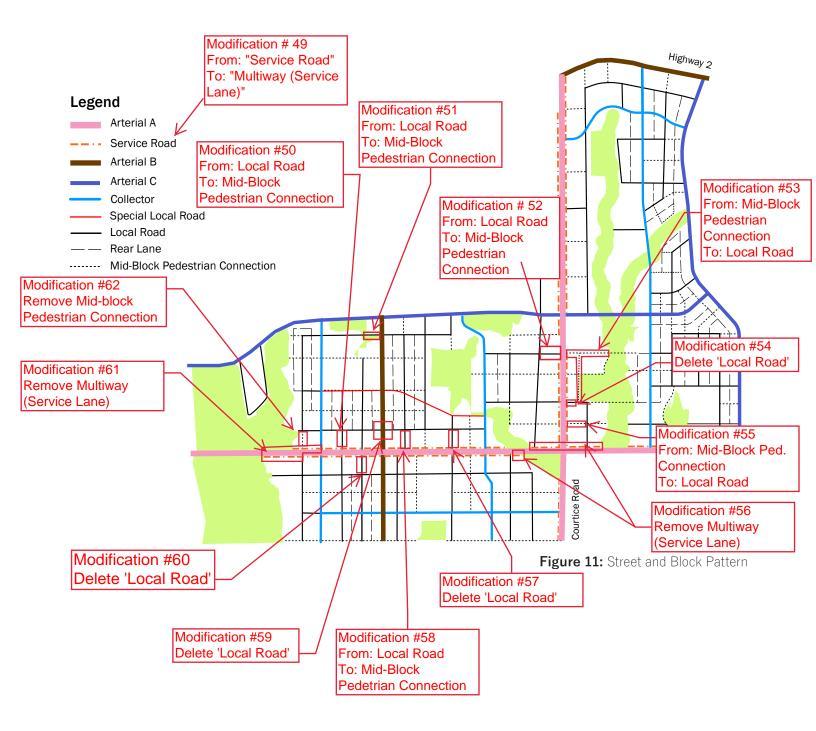


Figure 3: Demonstration Plan



## 6.4 ACTIVE TRANSPORTATION

Active transportation in Southeast Courtice promotes alternative modes of transportation to motorized vehicles. Opportunities will be provided to the community to access more mobility options and utilize specific infrastructure design to create a comfortable, well connected environment that aims to improve safety. Active transportation refers to all human-powered forms of transportation, including but not limited to walking and cycling. It will be designed to be inclusive for all users and abilities. The active transportation network consists of the pedestrian, cycling and trail networks, which comprise of both on- and off-street facilities. Please refer to **Figure 51** for a conceptual demonstration of the active transportation network.

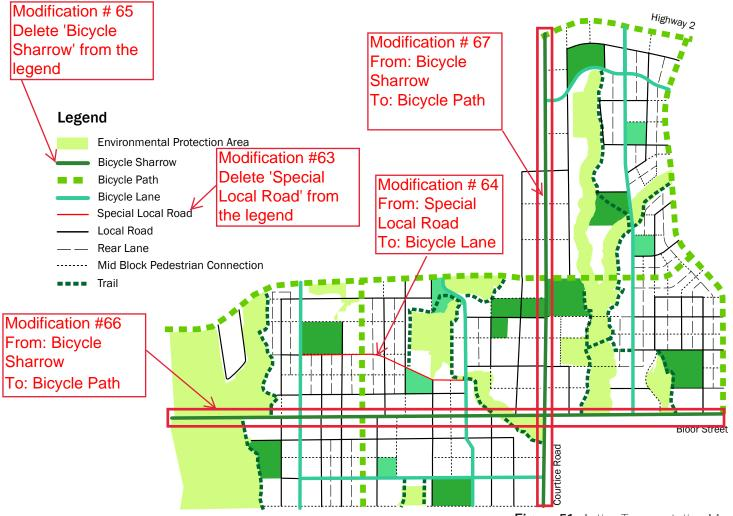


Figure 51: Active Transportation Map

