

Wilmot Creek Secondary Plan What is a Secondary Plan?



A policy document that is prepared under the Planning Act.



A document that includes detailed local development policies that guide growth in a defined area.



A Secondary Plan establishes:



the appropriate mix of land uses;



the height and density of development;



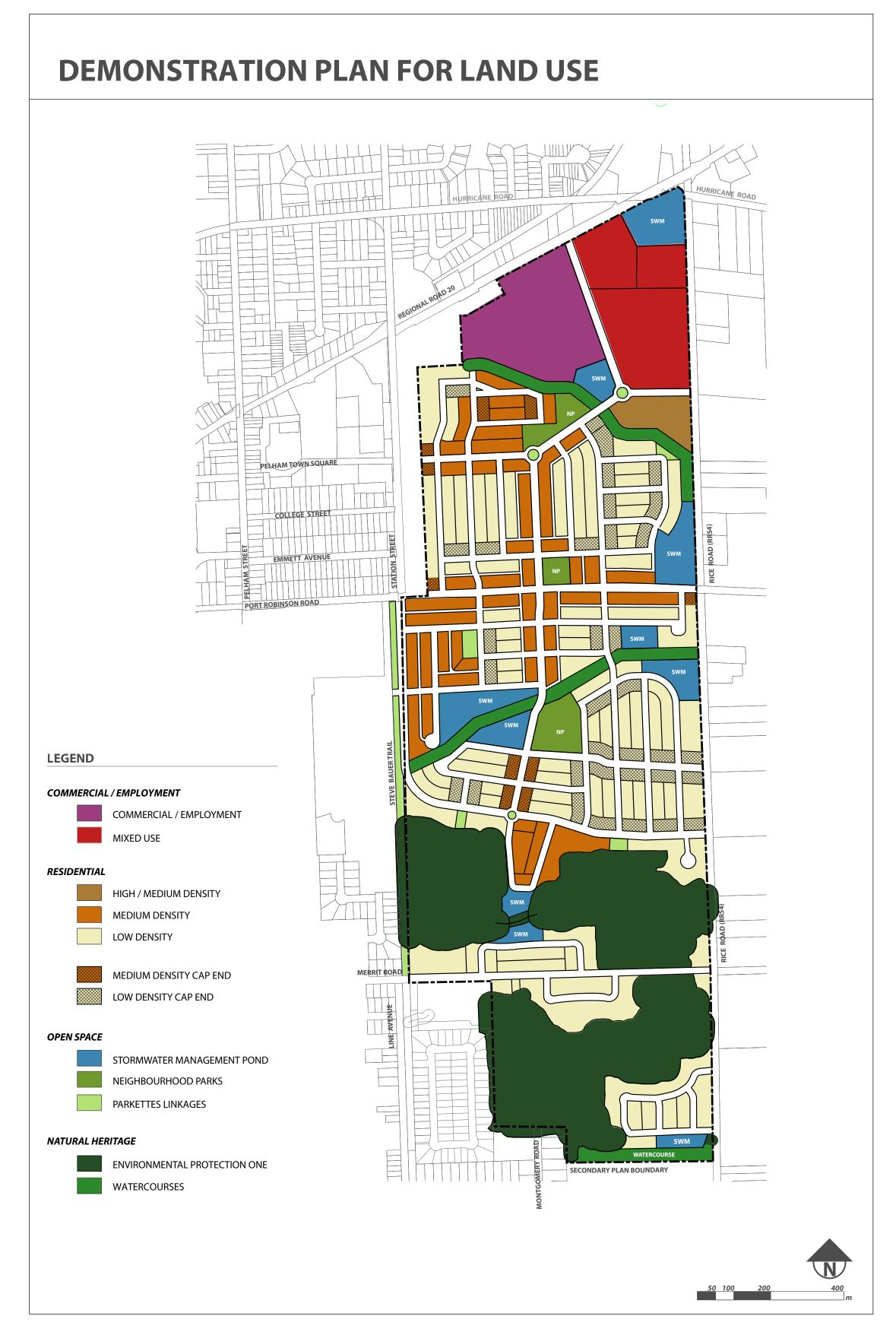
the road network, as well as trails and transit routes;



the parkland system; and,



protection for the natural heritage system.







Wilmot Creek Secondary Plan Preliminary WORKPLAN

12 month process

PHASE 1

Technical Background

Update Studies

Environmental Impact Study (GEO Morhpix) & (Savanta)

Air Quality Assessment (RWDI)

Archaeological Assessment (Archeoworks)

Geotechnical Investigation (Terraprobe)

Traffic Impact Assessment Parking Needs (GHD)

Noise and Vibration Study (HGC)

Fiscal Impact Analysis (Hemson)

New Studies

Active Transportation

Water and Wastewater Servicing Plan

Flood Plain Analysis and Stormwater Mgmt Plan

Landscape Analysis

Green Development Guidelines & Energy Plan

Urban Design Analysis

Hydrogeological Investigation and Water Balance Study

Public Input

Public Information Centre #1

Online Engagement

PHASE 2

Development Concept

Development Concept

Draft Reports

Secondary Plan

Urban Design Plan

Green Development Implementation Guidelines

Zoning By-law

Public Input

Draft Reports

Online Engagement

Public Information Centre #2

PHASE 3

Secondary Plan

Final Reports

Secondary Plan

Urban Design Plan

Green Development Implementation Guidelines

Zoning By-law

Public Input

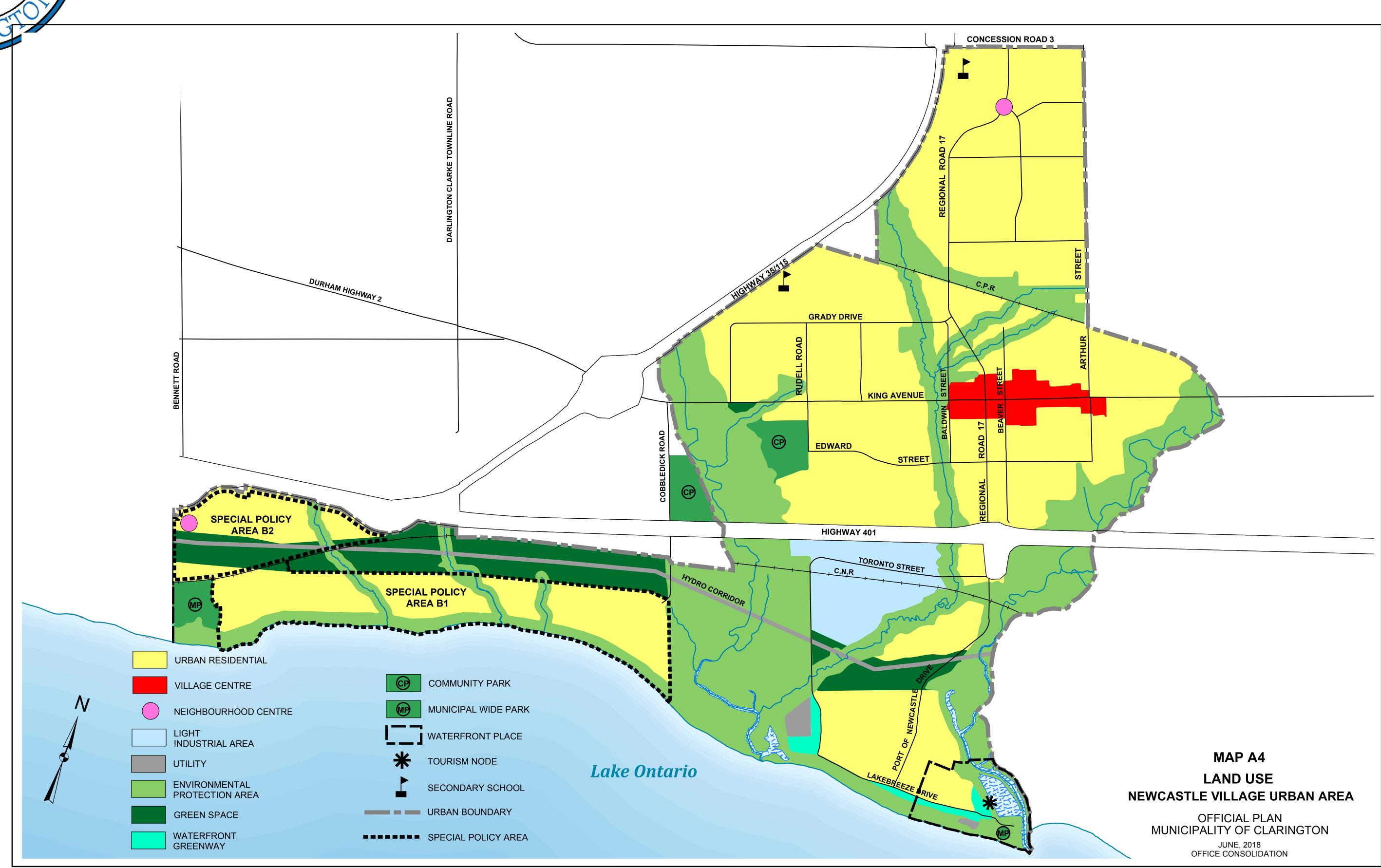
Online Engagement

Statutory
Open House

Statutory
Public Meeting

SECONDARY PLAN

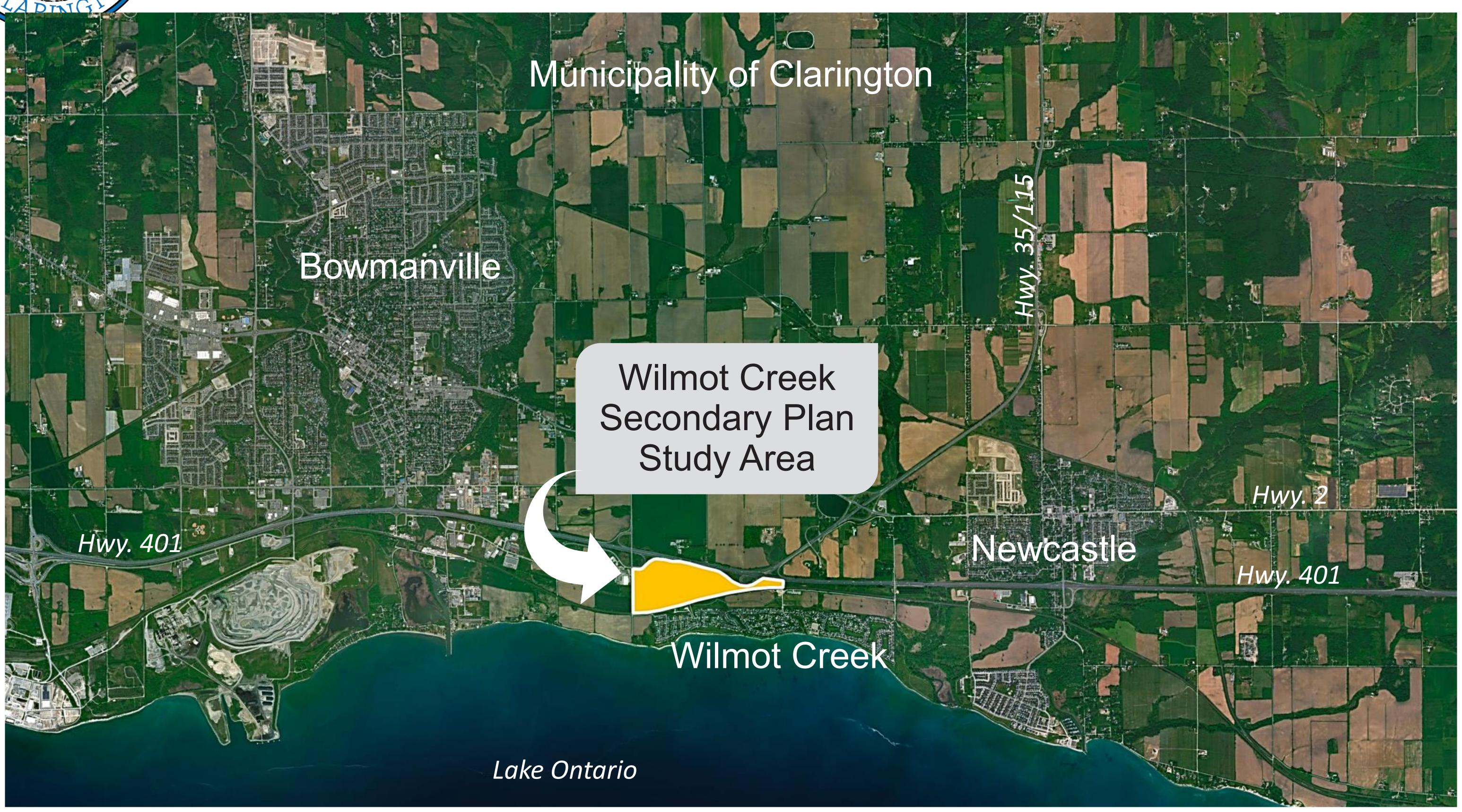
Wilmot Creek Secondary Plan OFFICIAL PLAN LAND USE MAP








Wilmot Creek Secondary Plan STUDY AREA - CONTEXT





Wilmot Creek Secondary Plan STUDY AREA



SECONDARY PLAN

we are here

Wilmot Creek Secondary Plan CONSULTATION EVENTS

May to July 2019 July to December 2018 January to April 2019 Phase 1 Phase 3 Phase 2 Technical Background Secondary Development Concept Plan **Public Public** Statutory Information **Open House** Information Centre #2 Centre #1 Statutory July 26 **Public** Review land use Meeting Issues and Expectations concepts and draft secondary plan Online Engagement / Project Website



Wilmot Creek Secondary Plan CONTACT US

Visit our website for updates

www.clarington.net/WilmotCreek

and an opportunity to submit your feedback at

wilmotcreek@clarington.net

Municipality of Clarington

Lisa Backus 905-623-3379 x2413

Carlos Salazar 905-623-3379 x2409

The Planning Partnership

Ron Palmer

416-975-1556 x227

Stacey McCulloch

416-975-1556 x237

Swerhun

Matthew Wheatley

416-572-4365