

# WILMOT CREEK secondary plan

## PUBLIC INFORMATION CENTRE PIC #1

July 26, 2018
The Wheelhouse

## Greetings from the Municipality



- Thank you for taking the time to join us this evening. This is the first of many opportunities for participation throughout the preparation of the Wilmot Creek Secondary Plan.
- Approvals that have been given to date:
  - Any concepts or plans presented before today will be considered background material to the process that starts today;
  - Region of Durham approved the expansion of the Newcastle Urban boundary to include secondary plans lands;
  - The policies and process that we are going to follow for this project come from Clarington Official Plan which has been approved by Clarington Council and Durham Region; and,
  - Clarington Council held a public meeting on Dec 4 for the approved Terms of Reference and the initiation of the Secondary Plan with the support to the WCHA.

## AGENDA



## Public Information Centre PIC #1

7:00 Open House

7:30 Welcome and Introductions

7:40 Presentation

8:00 Discussion

8:55 Wrap-up and Next Steps

9:00 Adjourn

### **PURPOSE**



- The Wilmot Creek Secondary Plan is an opportunity to establish a forward-thinking policy framework for a dynamic mixed use community complimenting the existing Wilmot Creek Adult Lifestyle Community.
- The Secondary Plan will provide the land use planning framework for the development of the final phases of the Wilmot Creek Community.
- Our team will prepare/refine the development concept for the Secondary Plan Area.
- Update/revise previous studies and prepare new technical studies to support the Secondary Plan.

## WHAT IS A SECONDARY PLAN?



- A policy document that is prepared under the Planning Act.
- A document that includes detailed local development policies that guide growth in a defined area.
- A Secondary Plan establishes:
  - the appropriate mix of land uses;
  - the height and density of development;
  - the road network, as well as trails and transit routes;
  - the parkland system; and,
  - protection for the natural heritage system.





## STUDY AREA - CONTEXT





## SECONDARY PLAN AREA





### **TEAM**



#### Municipality of Clarington

**Municipal Staff** will be responsible for coordinating the consultant team, reviewing the project deliverables, providing input, contributing local perspectives and organizing public events.



#### **Project Management and Municipal Planning**

The Planning Partnership (TPP) – Consulting firm with diverse expertise in urban planning, policy development, urban design, landscape architecture, landscape ecology, architectural control, public consultation, and graphic communications.



### **TEAM**



#### **Facilitation**

**Swerhun Facilitation** – Facilitation firm that designs and delivers consultation and engagement processes for decision-makers, making large, complex multistakeholder projects constructive and manageable.



#### Engineering

**SCS Consulting Group (SCS)** - Consulting engineering firm that specializes primarily in land development engineering as well as engineering design, review and planning study services to municipalities in the GTA.



#### **Transportation**

Thompson Ho Transportation Incorporated (thtinc) -

Transportation planning firm with expertise in transportation master plans, secondary plan networks, transportation systems analysis, corridor planning, and transportation policy.



### **TEAM**



#### Sustainability

**Urban Equation** - A real estate advisory firm deeply rooted in development and environmental sustainability that delivers advisory services to inform sustainability strategies, programs, and policy development.

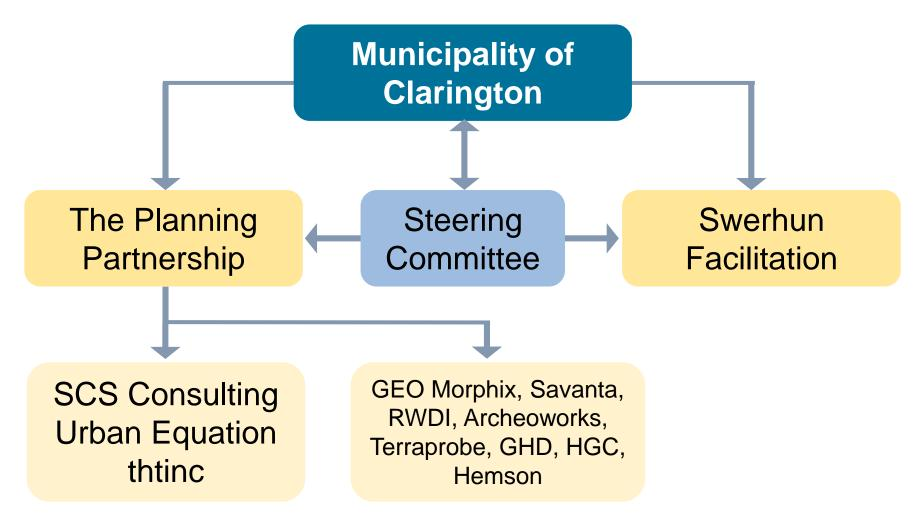


#### Additional Consultants to Update Existing Studies

- GEO Morphix
- Savanta
- RWDI
- Archeoworks
- Terraprobe
- GHD
- HGC
- Hemson

### TEAM STRUCTURE







## Wilmot Creek **Secondary** Plan **Preliminary WORKPLAN**

12 month process

#### PHASE 1

**Technical Background** 

#### **Update Studies**

Environmental Impact Study (GEO Morhpix) & (Savanta)

Air Quality Assessment (RWDI)

Archaeological Assessment (Archeoworks)

Geotechnical Investigation (Terraprobe)

Traffic Impact Assessment Parking Needs (GHD)

Noise and Vibration Study (HGC)

Fiscal Impact Analysis (Hemson)

#### **New Studies**

**Active Transportation** 

Water and Wastewater Servicing Plan

Flood Plain Analysis and Stormwater Mgmt Plan

Landscape Analysis

Green Development Guidelines & Energy Plan

**Urban Design Analysis** 

Hydrogeological Investigation and Water Balance Study

#### **Public Input**

**Public Information Centre #1** 

**Online Engagement** 

## PHASE 2 Development

Concept

**Development Concept** 

**Draft Reports** 

**Secondary Plan** 

**Urban Design Plan** 

Green Development Implementation Guidelines

**Zoning By-law** 

#### **Public Input**

**Draft Reports** 

**Online Engagement** 

Public Information Centre #2

## PHASE 3 Secondary Plan

Final Reports

**Secondary Plan** 

Urban Design Plan

Green Development Implementation Guidelines

**Zoning By-law** 

#### **Public Input**

**Online Engagement** 

Statutory Open House

Statutory Public Meeting

### PHASE ONE

#### **Technical Background**

July to December 2018

#### Public Information Centre #1 / Online Engagement

 Study and team introduction, establish issues/ opportunities and a vision for the Secondary Plan Area.

#### Tasks

- Coordinate the update of Existing Studies prepared for the previous application:
  - Environmental Impact Study
  - Air Quality Assessment
  - Archaeological Assessment
  - Geotechnical Investigation
  - Traffic Impact Assessment, Parking Needs
  - Noise and Vibration Study
  - Fiscal Impact Analysis



## PHASE ONE (cont'd)

#### **Technical Background**

July to December 2018

#### Tasks

- The consulting team will initiate a review of background information and undertake the preparation of new Technical Studies:
  - Active Transportation
  - Urban Design
  - Water Wastewater Servicing Plan
  - Floodplain Analysis/Stormwater Management Plan
  - Landscape Analysis
  - Green Development Guidelines



## PHASE TWO

#### **Development Concept**

January to April 2019

#### Tasks

- Prepare development concepts
- Evaluate the concepts, determine the best elements for a Preferred Plan
- Prepare a Draft Secondary Plan and Zoning By-law for review

#### Public Information Centre #2 / Online Engagement

- Present development concepts to gain feedback for the development of the Preferred Plan.
- Present initial policy framework for Secondary Plan



## PHASE THREE

#### Secondary Plan

May to July 2019

#### **Tasks**

- Finalize Preferred Plan for Wilmot Creek Secondary Plan Area
- Finalize Secondary Plan and Zoning By-law

#### Statutory Public Open House / Online Engagement

Present the revised Secondary Plan, Green
 Development Guidelines, and Zoning By-law.

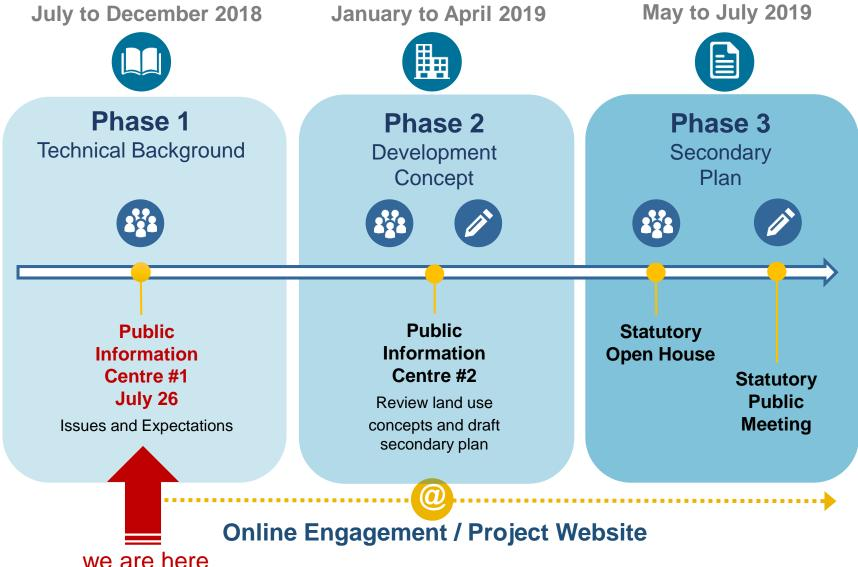
#### **Statutory Public Meeting**

 Present the Wilmot Creek Secondary Plan and Zoning By-law to Planning and Development Committee.




### **CONSULTATION EVENTS**







## Questions?





## Issues / Opportunities



## DISCUSSION



#### **QUESTION #1**

What features should be included in the design of the new community?

## DISCUSSION



#### **QUESTION #2**

What potential issues could arise related to the new community?

What suggestions do you have, if any, on how the Municipality and their consultant team could best address those issues?

### DISCUSSION



#### **QUESTION #3**

How can the Project Team (the Municipality and their consultants) best stay connected with the community going forward?



## Next Steps



### **NEXT STEPS**



#### Phase 1 – Technical Background

- The consulting team will initiate a review of background information
- Existing studies will be updated
- New Technical Studies will be prepared
- An online survey with PIC #1 questions will be created for further public input
- We will draft a vision and guiding principles for the Secondary Plan Area based on feedback received from Public, Staff and Steering Committee





## Visit our website for updates www.clarington.net/wilmotcreek

## and an opportunity to submit your feedback at wilmotcreek@clarington.net

Municipality of Clarington

The Planning Partnership

Lisa Backus

Ron Palmer

Carlos Salazar

Stacey McCulloch

**Swerhun** 

**Matthew Wheatley**