

## Land Acknowledgement Statement

The Municipality of Clarington is situated within the traditional and treaty territory of the Mississaugas and Chippewas of the Anishinabeg, known today as the Williams Treaties First Nations. Our work on these lands acknowledges their resilience and their longstanding contributions to the area now known as the Municipality of Clarington.




## **Public Information Centre Agenda**

- Review of existing Soper Creek Trail network
- Proposed project scope, features and design rationale
- Proposed trail alignment
- Challenges and constraints
- Project timing
- Future surrounding area improvements
- Questions and comments



# **Existing Soper Creek Trail Network**





## **Project Rationale**

- Soper Creek Trail has become very popular and is heavily used
- Completes Soper Creek Trail network south of the CP Rail corridor
  - Provides buffered alternative to Mearns Avenue for north-south travel
- Extension of trail (~650m) for recreational neighbourhood use
- Increased public access to Municipally owned creek valley lands
- Will provide access and connect to future development lands to the north
- Part of continuous trail network to southeast Bowmanville employment lands



## **Proposed Soper Creek Trail Phase 3**



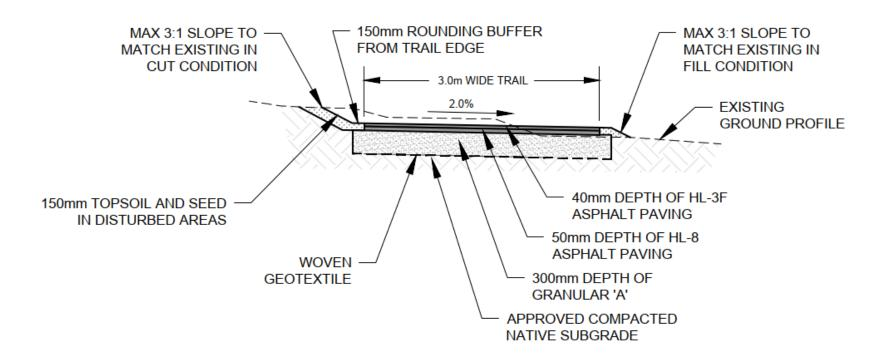
- ► Plan available at: <u>www.clarington.net/SoperCreekTrail</u>
- ► Google Search (first result) → 'Clarington Soper Creek Trail Phase 3'



- Extension of trail from Phase 2 terminus to Cotton Street
  - 3.0m paved asphalt trail → Same width as previous phase
  - Painted centerline







#### TYPICAL TRAIL CROSS SECTION

NOT TO SCALE



- Inclusion of benches for seating / rest area
  - Will include extended width concrete platform for accessible rest area





• Installation of culverts / erosion protection to facilitate drainage





- Protective fencing for areas close to creek
  - 1.8m high chain link fence as a safety barrier





#### **Challenges and Constraints**

- Limit disturbance to natural landscape
- Suitable grades along the trail alignment
- Limit ecological impacts to creek valley
- Finding 'happy medium' between distance to private property and creek



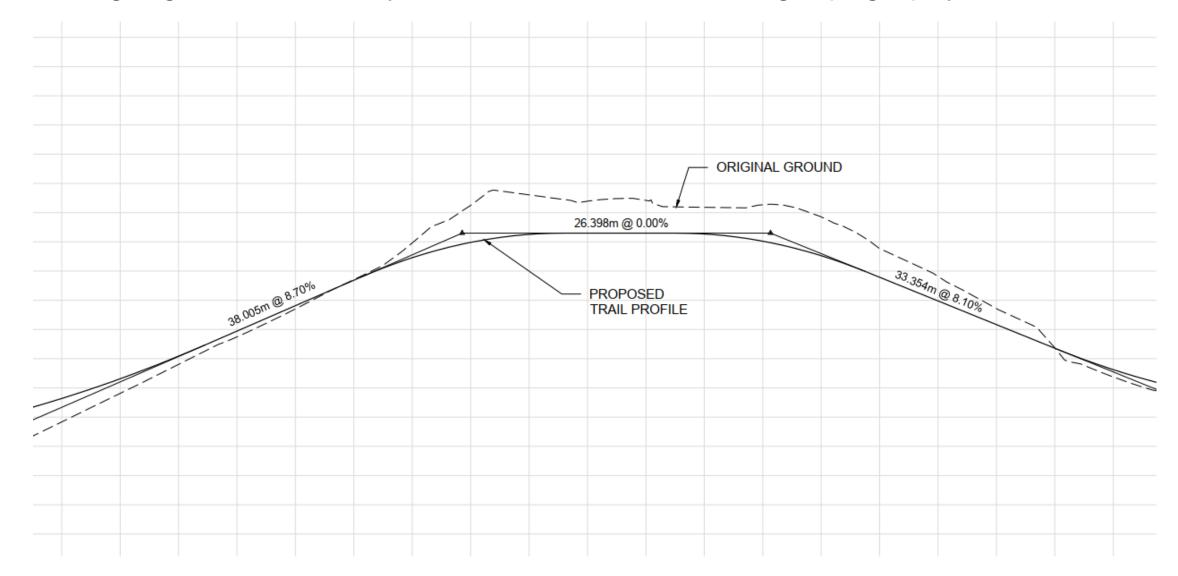
## **Challenges and Constraints**

Limit disturbance to natural topography / vegetation Suitable grades along the trail alignment (Max. 8% target)

- Trail profile will match existing topography as much as possible
- Earthworks are required to achieve suitable and traversable grade
- Achieve cut/fill balance to avoid filling within Soper Creek floodplain

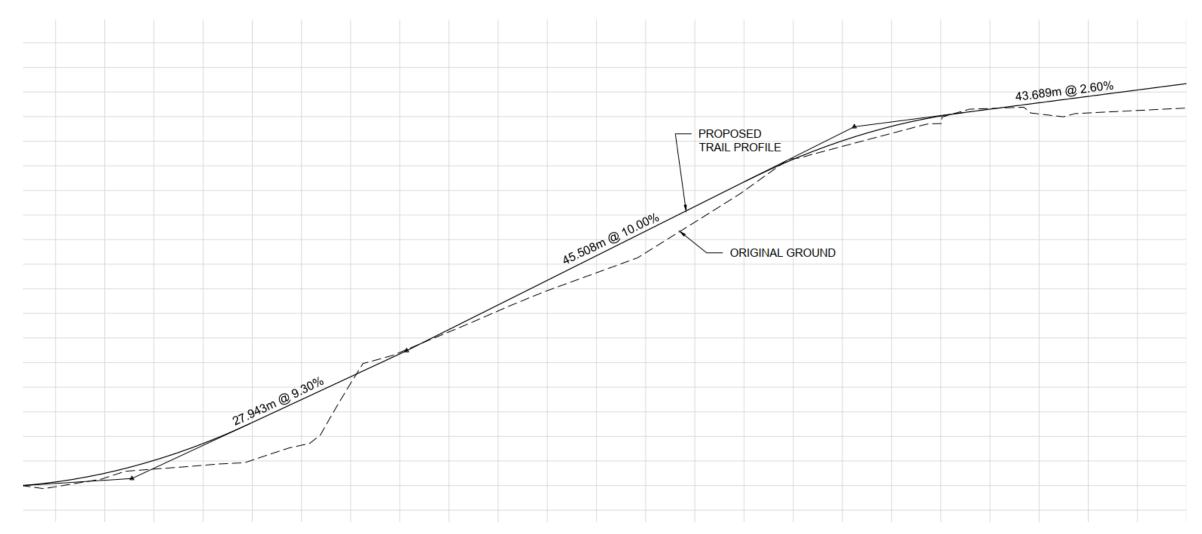


Target grades not always achievable to suit existing topography





Target grades not always achievable to suit existing topography





# **Challenges and Constraints**

Limit ecological impacts to creek valley





## **Challenges and Constraints**

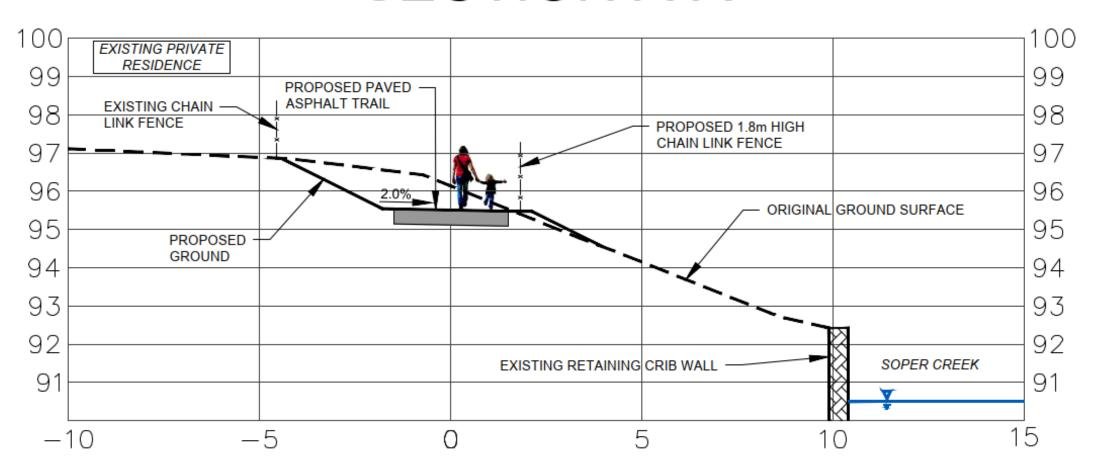
Finding 'happy medium' between distance to private property and creek





Maintain privacy and safe distance from creek

#### **SECTION A-A**





## **Project Timing**

- Project will also be consulted with CLOCA and Active Transportation and Safe Roads Committee for design refinements
- Construction anticipated to occur in August-October
  - Avoids overlap with brook trout spawning movements in creek (until July)
- Expected duration ~6-8 weeks
- Existing trail to remain open
- Expected working hours Monday Friday 7AM to 7PM
  - Saturday work is possible but unlikely (7AM to 5PM)
  - No Sunday or Statutory Holiday work is permitted
- Construction notice circulations will occur several weeks in advance of construction start

## **Future Surrounding Area Improvements**

- Re-development of former Bowmanville Zoo lands into passive Community Park
- Possible future connection across Soper Creek to re-development of Jury Lands (Camp 30) mixed use lands
- Connection to the Timber Trails Subdivision
  - (east side of Creek south of Concession Street)
- Connection to Toyota Trail (south of Hwy 2)



#### **Questions and Comments**



Robert Brezina, P. Eng.

Capital Works Engineer

Planning & Infrastructure Services

Municipality of Clarington

40 Temperance Street, Bowmanville ON L1C 3A6

905-623-3379 ext. 2331 | 1-800-563-1195

RBrezina@Clarington.net



Kevin Heathcote, P. Eng.

Capital Works Supervisor

Planning & Infrastructure Services

Municipality of Clarington

40 Temperance Street, Bowmanville ON L1C 3A6

905-623-3379 ext. 2302 | 1-800-563-1195

KHeathcote@Clarington.net



Thank you

Municipality of Clarington 40 Temperance Street Bowmanville, ON L1C 3A6

905-623-3379

Toll Free: 1-800-563-1195

TTY: 1-844-790-1599 info@clarington.net

www.clarington.net

Clarington

